CONSTRUCTION OF A NATIONAL HYDROGEN AND OXYGEN ISOSCAPE FOR COLOMBIA AS A BASELINE FOR THE IDENTIFICATION OF REGION OF ORIGIN OF UNIDENTIFIED VICTIMS OF THE INTERNAL ARMED CONFLICT.

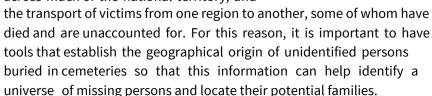


AUTHORS

- Daniela Orozco Ramelli, Senior Forensic Anthropologist. EQUITAS.
- Dr. Tiffany B. Saul, Research Assistant Professor, Forensic Institute for Research and Education at Middle Tennessee State University - AAFS Member, Anthropology Section.
- **Ana Carolina Guatame García**, Forensic Anthropologist, MSc. EQUITAS.
- **Jonathan Drake,** Senior Program Associate with the Geospatial Technologies Project, MSc. AAAS.
- Erica Andrea Castaño Osorio, Anthropologist, BA. EQUITAS

SUMMARY

The armed conflict in Colombia generated the forced displacement of thousands of victims, the recruitment of people by illegal armed groups who then were deployed across much of the national territory, and



OBJECTIVE

The purpose of this research was to construct a national hydrogen and oxygen isotope reference map for Colombia based on tap water simples (drinking water), which will guide both the identification of unidentified persons within the country and contribute to global reference databases, such as the University of Utah's database Waterlsotopes.org.

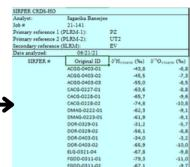
METHODOLOGY

- 1 Selection of cities to be sampled
- 3 Transfer and analysis of Samples

Isotopic Water Analyzer

Picarro I 2130-i

SIRFER - UTAH



Collection of samples

Isoscape Construction

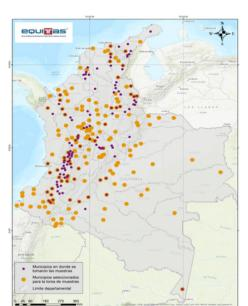
Nearest Neighbor

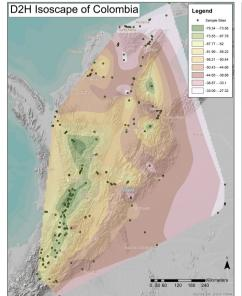
The values of δ 2H range from -0.9 ‰ in the Amazon region to -80.6‰ in the Santander region.

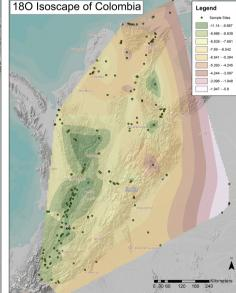
The values of δ 180 range between -0.1‰ in the Amazon region and -11.3‰ in the Santander region



271 samples in 26 departments







dorozco@equitas.org.co equitas.org.co